#10 Sawyer Co Tuscobia Rehab (Wooddale to Washburn)

State of Wisconsin **Motorized Recreation Grant Application** Department of Natural Resources For: (choose all that apply) Form 8700-159 (R 02/2024) dnr.wi.gov Page 1 of 5 Due Date: April 15 ☐ Snowmobile Trail Aid Notice: Completion of this form is required under Wisconsin Statutes 23.09(26) and 23.33. Failure to complete this form will result in denial of financial assistance. Personally identifiable information found on this form is not intended to be used for any other purpose. The Department of Natural Resources (DNR) may provide this information to requesters as required by Wisconsin's Public Records law (ss. 19.31 - 19.39, Wis. Stats.). **Instructions:** Applications may combine more than one source of funds. They may **DNR Use Only** be submitted for consideration of traditional ATV, UTV, Snowmobile and Motorized Category Number Stewardship funding. Submit one copy of all forms and attachments. See Page 2 for necessary attachments. Send applications to your Community Services Specialist. Section 1: Applicant Information Applicant / Organization Name Check Recipient: Individual other than authorized individual to act on behalf of the applicant. Sawyer County Forestry Department Select if the same as applicant. Individual Authorized to Act on Behalf of Applicant per Resolution Check Recipient Name (Name to Appear on Check) Greg Peterson Title Title Forest Administrator Address Address 10610 Main Street, Suite 100 City State ZIP Code City State ZIP Code Hayward WI 54843 Telephone Number Email Address (715) 634-4846 greg.peterson@sawyercountygov.org Section 2: Project Information Required for all Projects **Project Title Current Funded Miles** New Miles (if applicable) Tuscobia Rehab Wooddale to Washburn Co Line 4.2 Township Range **GPS Coordinates:** County Section 1/4 1/4 1/4 ΟE Lat. 9 Sawyer 37 N W Long. **Project Description Summary** This application is for rehabilitation of 4.2 miles of summer ATV Trail 10 the Tuscobia Trail from Wooddale Road to the Washburn County line. This portion of the trail currently has poor quality material on it and has poor drainage. This section of trail will have three inches of gravel 12 feet wide placed down and crowned. I certify that all maintenance land use agreements are on file. **Estimated Cost** Maintenance Acquisition Insurance Development Bridge Rehab. Trail Rehab. **Total Estimated Cost** \$87,450.00 \$87,450.00 Leave Blank - DNR Use Only **Applicant Certification** Printed Name of Authorized Official Official's Title Greg Peterson Forest Administrator As the applicant's authorized official, I certify that, to the best of my knowledge, the information in this application is true and correct.

Signature of Authorized Official

Motorized Recreation Grant Application

Form 8700-159 (R 02/2024)

Page 5 of 5

Appendix B – Required for Trail/Qualified Troute Rehab, Reroute, or Development		
)	
County Township Range Section 1/4 1/4 GPS Coordinates:		
Sawyer 37 N 9 • W Long.		
Funded Trail Name or Number (SNARS if applicable) Has this trail ever received development or rehabilitation funds in the		
Tuscobia Trail 10 past?		
Trail is located on: Length of Easement or Landowner Use Agreement Expiration Date		
O Private property Public property years		
Landowner Where Trail is Located Telephone Number		
WI DNR		
What other recreational trail uses are planned for this trail?		
This is a dual funded snowmobile/ATV trail.		
If there are other Recreational uses planned, how much of the trail development/rehab. cost will be paid for by other users?		
None		
How many miles would be affected if this project is not funded? Will this result in closure of a trail?		
3.1 Yes No		
Is this a critical section to the overall trail system?		
Yes No		
Does any section of this trail contain a bridge? Yes No Will this bridge require rehabilitation now or in the next few years? Yes No No What is the weight of your puller & or in the next few years? Yes No No Yes	lrag/	
lbs.		
Yes No Have you contacted your local <u>DNR Water Management Specialist (WMS)</u> regarding a permit?		
Yes No Is a permit needed? (Please provide any written correspondence from WMS.)		
Yes No Will this project be located near or cross any intermittent or perennial waterway? Surface Water Data Viewer		
Yes No Will this project be located near or cross any wetland?		
Yes No Will this project involve land disturbance – including clearing and grubbing – of 1 acre or more of land? (Less than 4/10th mile for a typical trail) DNR Storm Water Contact List		

Trail Project Detailed Description

This application is for rehabilitation of 4.2 miles of summer ATV Trail 10 the Tuscobia Trail from Wooddale Road to the Washburn County line. This portion of the trail currently has poor quality material on it and has poor drainage. This section of trail will have three inches of gravel 12 feet wide placed down and crowned.

State of Wisconsin Department of Natural Resources PO Box 7921, Madison WI 53707-7921 dnr.wi.gov

Project Name:

Recreation Grant Project Cost Estimate Worksheet

TOTAL \$

\$87,450.00

Form 8700-014 (R 02/23)

Prepared By:

Page 1 of 2

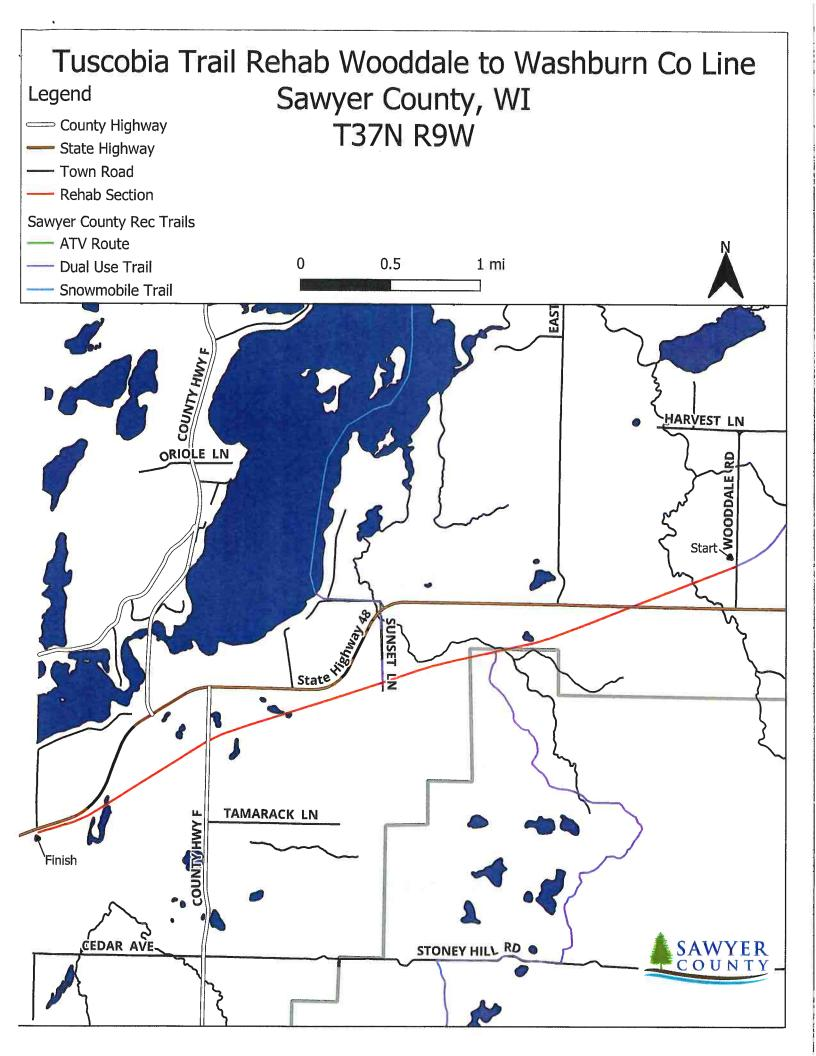
Date

For use with Recreation Grant Application Forms

County Project Applicant: Landowner Name Sawyer Sawyer County Forestry Department Sawyer County	Public Private
	10:
Indicate - (C) Contract , (F) Force Acct., (D) Donated	2.70
DEVELOPMENT PROJECT ITEMS List by individual item or break down by Use Areas (See Item List On Back Of This Form) Quantity Unit of Measure Compo	
C Surfacing 3/4" gravel (\$26.00/yard) 2,475 yards	64,350.00
C Grading (\$5,500/mile) 4.2 miles \$5,	500.00 23,100.00

NOTE:

- For development projects, contingency and indirect costs are <u>not</u> eligible expenses.
- For acquisition projects, complete the Acquisition Project Cost Estimate Section of this form.



Tuscobia Trail Rehab Wooddale to Washburn Co Line Legend Sawyer County, WI **T37N R9W**

— County Highway

State Highway

Town Road

Rehab Section

Sawyer County Rec Trails

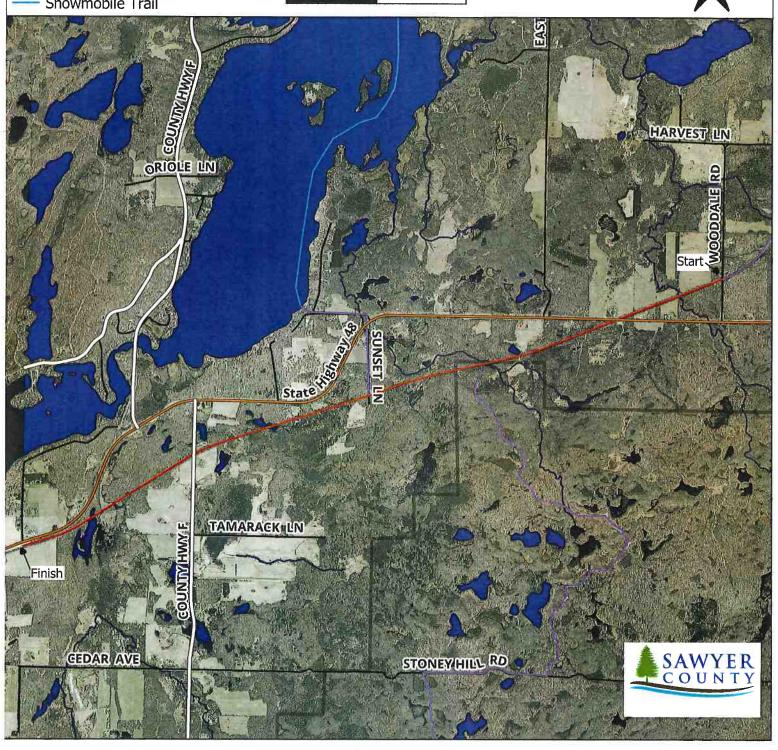
ATV Route

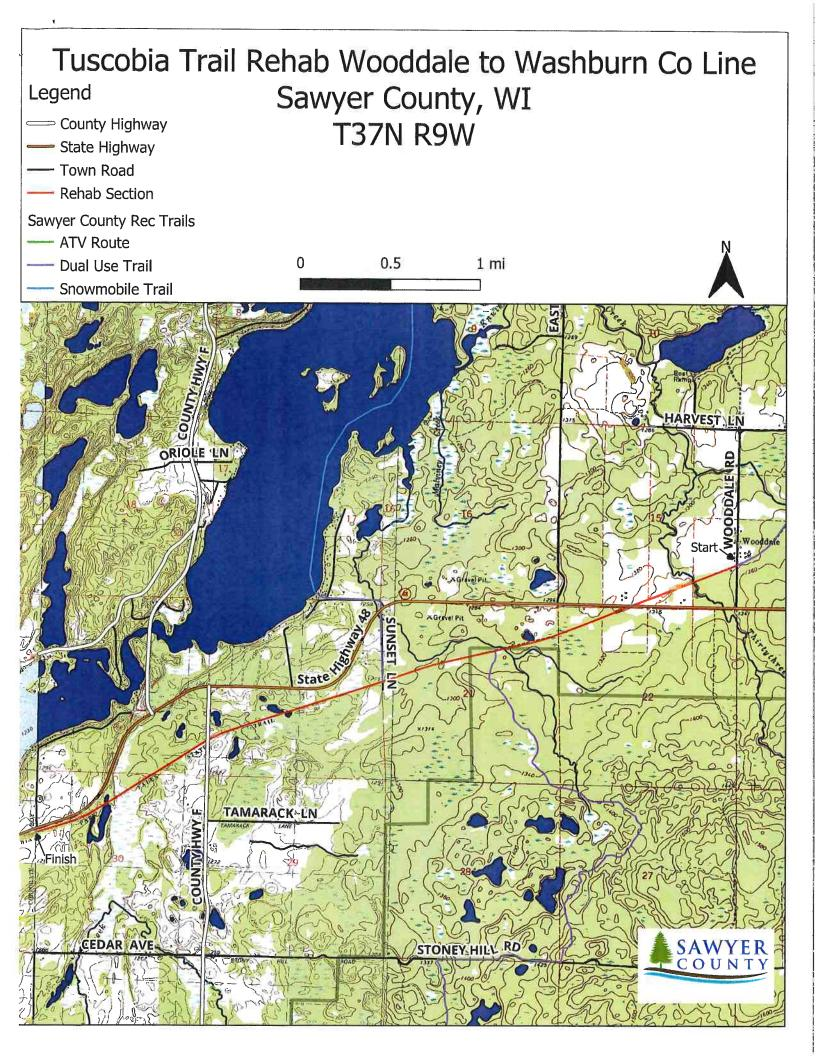
Dual Use Trail

Snowmobile Trail

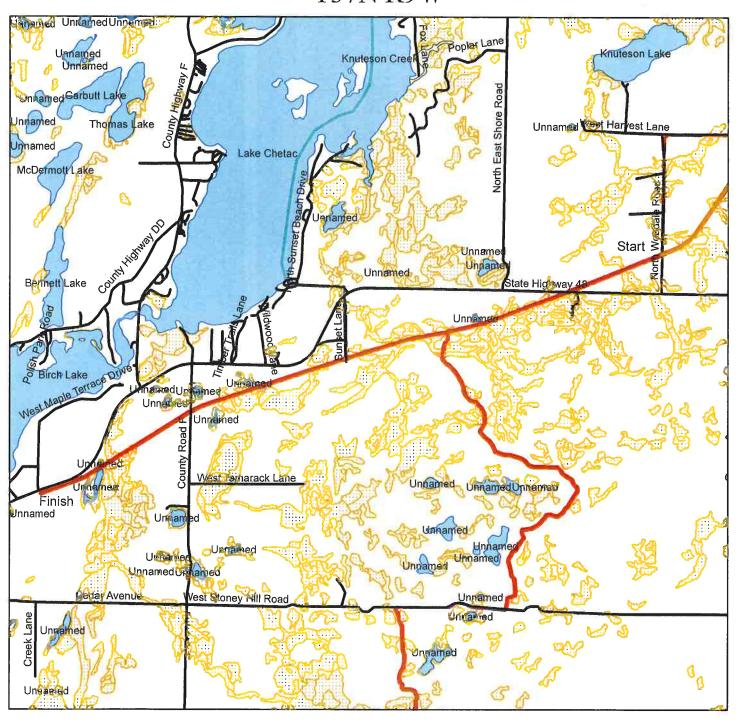
0 0.5 1 mi



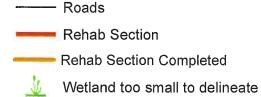





Tuscobia Trail Rehab Wooddale Road to Washburn Co Line Sawyer County, WI T37N R9W



Legend









Wetland Class Areas



www.dairystatebank.com

715-354-3411 | Member FDIC



Banking on Relationships, INVESTING IN OUR COMMUNITIES

RICE LAKE | MENOMONIE | BIRCHWOOD | BLOOMER | COLFAX | CUMBERLAND DOWNSVILLE | HAUGEN | PRAIRIE FARM | TURTLE LAKE | WHEELER

